How to find us

From the North

Leave the M6 at junction 40. Take the A66 to Threlkeld and St John's-in-the-Vale and then the A591 to Ambleside. St Martin's is on the left as you enter the town opposite the main tourist car park.

From the South

Leave the M6 at junction 36. Take the A590 and A591 for Keswick and Ambleside. The A591 forms the main road through Ambleside and the college is on the right-hand side of the road as you leave the town, immediately after the right-hand turn to Kirkstone.

By Rail

The nearest railway station to Ambleside is Windermere. A taxi-ride or bus journey to the railway station is 20 minutes. Stations for the area include Lancaster and Oxenholme - the Lake District on the main West Coast line. There is a branch line connecting Oxenholme to Kendal and Windermere. There is a regular local bus service to Windermere which stops directly outside the college.

By Coach

National Express Rapide services from London (Victoria) to Kendal, Ulverston, Ambleside, Barrow and Windermere. More details are available from your local coach travel agent or National Express. **Tel 08705 808080.**

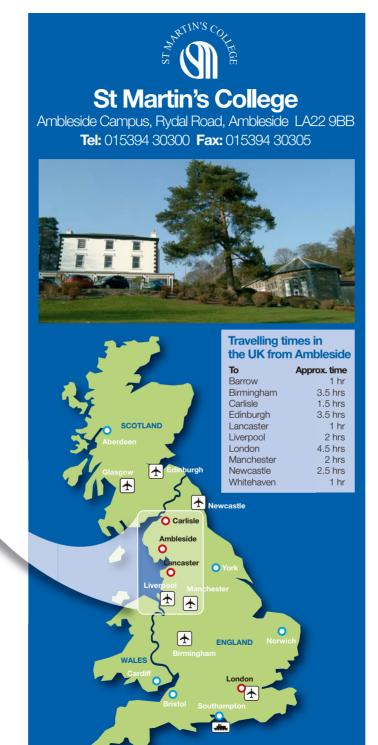
By Air


Manchester, Glasgow, Leeds/Bradford, Liverpool and Newcastle airports offer easy access to the area. Manchester Airport has its own rail station with direct services to Windermere.

Car Parking

Visitors should use the Pay and Display parking. For those visiting by invitation parking may be booked in advance.









What we offer

The Campus has been designed to make the most of its unique setting. Originally a College of Education set up by educational pioneer Charlotte Mason in the 1890s, it became part of St Martin's in 1996. A major on- going refurbishment programme means it will remain a popular destination for all types of student from far and wide.

The two main buildings are the Outdoor Studies Centre, which incorporates teaching rooms, a lounge, showers and storage and drying areas and the newly opened Learning Resource Centre houses the library, computing facilities, media suites and extensive teacher training resources.

Accommodation

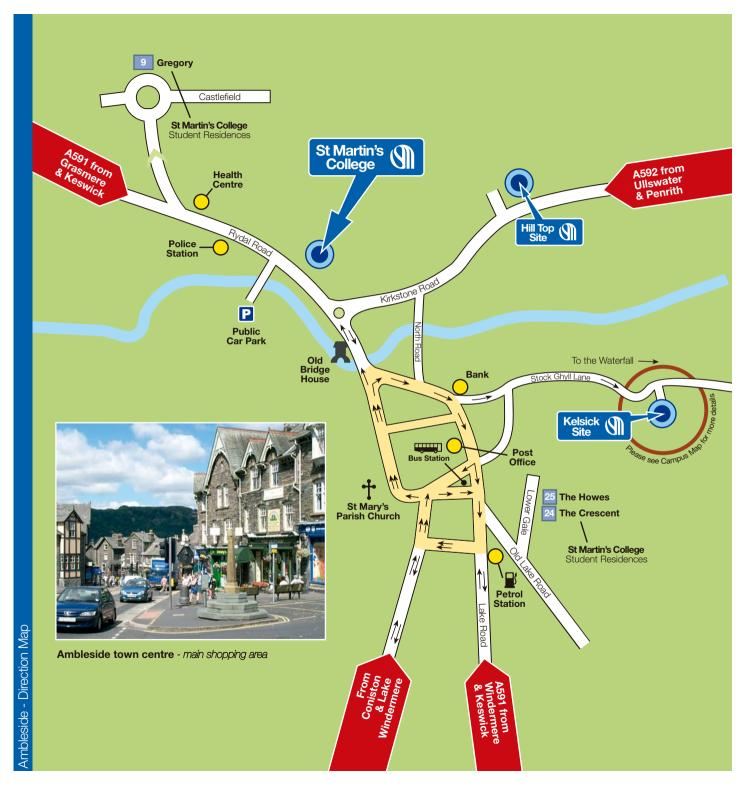
The halls of residence are small friendly units, each with a well- equipped kitchen on every floor and all within 10 minutes walk of the campus. Some of the houses have their own laundry and some accommodation is self-catering. Meal plans are also offered during the week, leaving you free to do what you want at weekends.

Sport

The Sports Hall offers 5-a-side football, basketball, table tennis and badminton and, outside, hockey, football, tennis and netball. If you feel a little more adventurous, you can use the indoor climbing wall on campus. As a student at Ambleside, you'll also have access to the activities on Lake Windermere, which is just down the road.

What else is available?

Off Campus, there is no shortage of things to do. There are local clubs for virtually every interest, from dancing and keeping fit to theatrical and choral presentations. There are cinemas, theatres and sporting venues in Ambleside and nearby. As well as the local shops, which feature the largest selection of outdoor shops in the UK, there are many more within easy travelling distance. There is a ski slope in Kendal, and swimming pools in Windermere and Kendal as well as horse riding. If the thought of all this activity is too much, and you want to wind- down, you could always join a Tai Chi or Qi Gong class.





• Student Residences

2 Beechfield

• Student Residences

3 Charlotte Mason Library

Ground Floor

- Library Reception • Information Services Help Desk
- ICT Teaching Rooms
- ICT Open Access Room • ICT Technicians

First Floor

- Study Areas
- Main Collection
- Individual & Group Study Rooms
- Photocopier & Laminator
- Second Floor Study Areas
- Teaching Practice Collection • Internet Café
- Careers Library & SDAS Resources
- 4 Drama Studio

6 Granary

- Domestic ServicesAccommodation
- Hospitality Manager
- 7 Greenbank North

• Student Residences

8 Greenbank South • Student Residences

9 Gregory

(see Direction Map for location)
• Student Residences

10 Hazeldene

- Student Residences
- 11 Heathfield • Student Residences
- 12 Helvellyn
- Student Residences
- 13 Hill Top
- School of Sport & Outdoor Studies
- Geography

- (see Direction Map for location)

- History
 Religion & Philosophy
 Art & Technology
 Cumbria Development Education Centre
 Cumbria Youth Alliance
 Centre for Educational Leadership (CEL)

15 Kelsick House

(see Direction Map for location)

Business Community Enterprise Unit
Science Learning Centre North West

16 Little Barn

- Distance Learning Office (Lower Ground Level)
 Student Development & Advisory
 Service Office (SDAS) One Stop Shop Careers Guidance, Disability Support, Academic Skills, Finance Advice International Student Advice &
- Complaints, harassment & adjudication
- Chapel

17 Low Nook

- Education Development Unit
- 18 Millet

- **Ground Floor**
- Reception DeskCampus Administrator
- Finance Office
- Conference/timetabling Officer
 Percival Lecture Theatre
- Rydal RoomGrasmere Room
- LoungeDining Room
- Smartis Bar

- Catering OfficesStaff RoomLoughrigg Dining Room First Floor
- Quality Assurance Standards Office School Partnership Office
- Thematic Networks Office
- Hawkshead/ConistonEducation Offices
- Second Floor
- Marketing, Recruitment and External Relations Offices (MRER)
 Education Offices
- Langdale Room
- Occupational Health Office

- Sports Hall
- Enid Hobba Dance StudioClimbing Wall

21 Springfield

• Student Residences

22 The Barn

- Barn Theatre
- Barn North/Barn SouthThe OverDraught Bar (SU)

23 The Beehive • Meeting Room

24 The Crescent

- (see Direction Map for location)
 Student Residences
- 25 The Howes

26 Wansfell

- (see Direction Map for location)
 Student Residences
- Student Residences